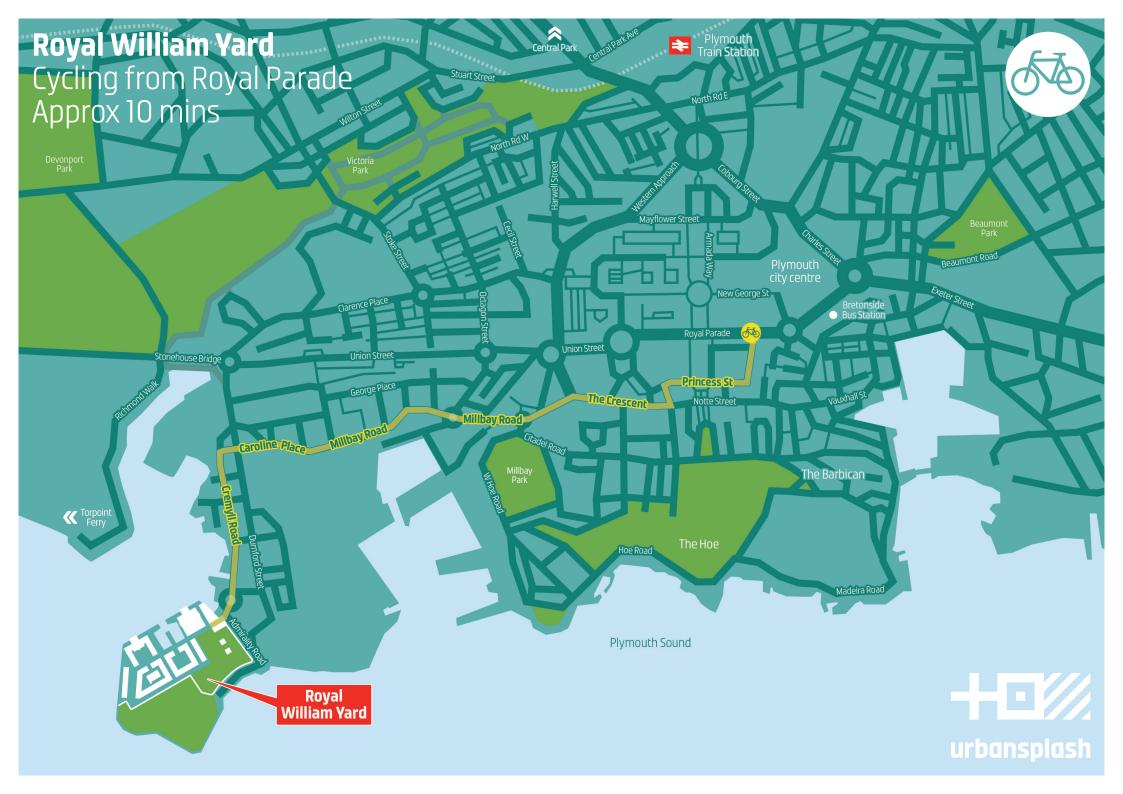
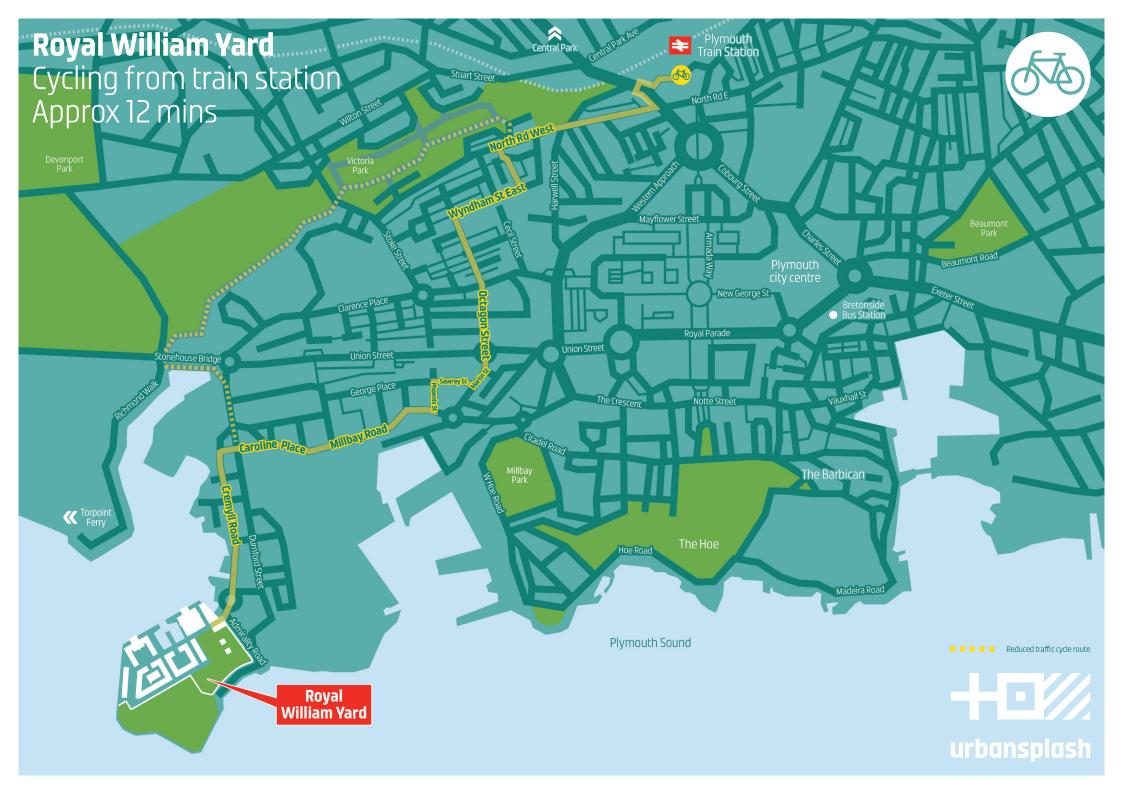


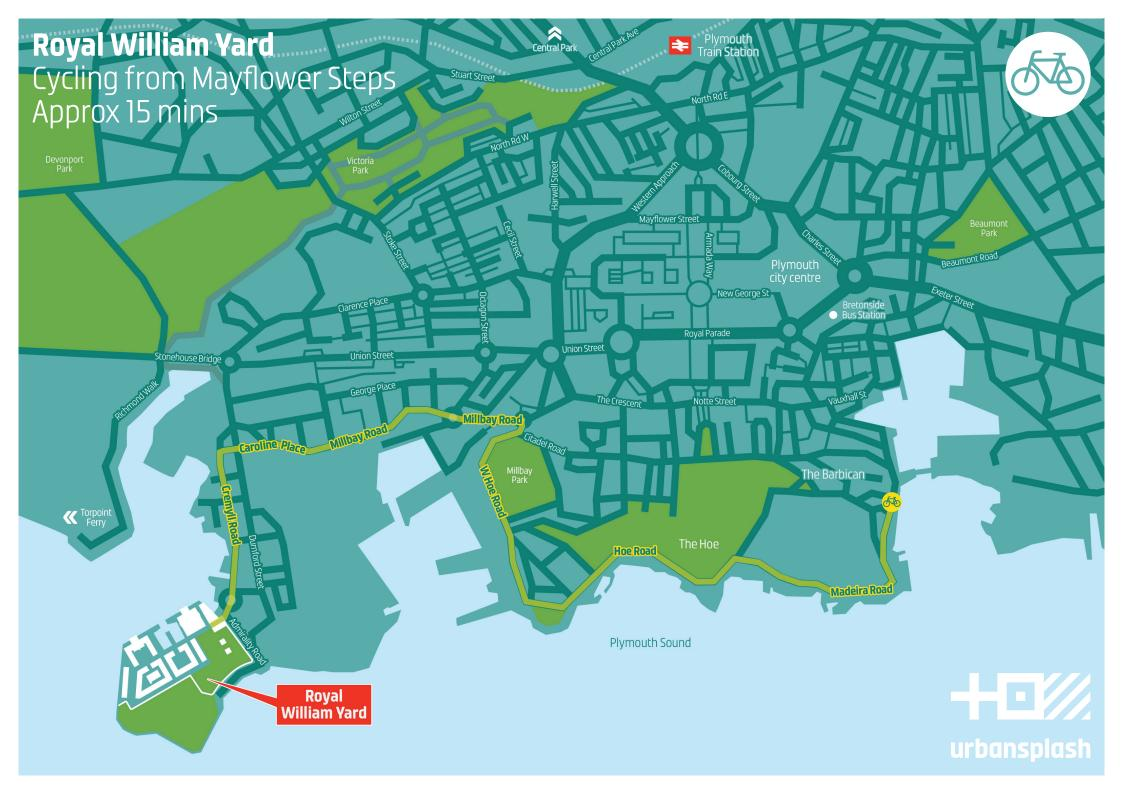
Getting to Royal William Yard Cycling













Information about public transport in Plymouth can be found at **www.travelinesw.com**

Plymotion is a scheme that aims to make it easier for you to get around Plymouth by bus, by bike and on foot. Find out more at **www.plymouth.gov.uk/plymotion**

For local cycling routes and advice visit www.plymouth.gov.uk/cycling

An alternative cycling route planner can be found at **www.cyclestreets.net**

For more information about the South West Coast Path, visit www.plymouth.gov.uk/swcp

For information about visiting The Yard by bus, visit www.plymouthbus.co.uk/34

The latest bus timetables can also be found at www.plymouth.gov.uk/buses

A seasonal waterbus operates between Royal William Yard and the Barbican Mayflower Steps, near Plymouth city centre.

More information can be found at www.royalwilliamyardharbour.co.uk/ferry.php

For national rail enquiries, including information about services to and from Plymouth, visit www.nationalrail.co.uk

Find car park locations in Plymouth at www.plymouth.gov.uk/carparks







